

SR-39 ROTOMILL AND OVERLAY BETWEEN SR-158 (MP 13.792) AND SR-167 (MP 17.702) (27' ROW ASSESSED) - 12/09/2011

HYDROLOGY

WATERSHEDS

Watersheds Intersected:

Wheeler Creek-Ogden River: 0.1 acres

Pineview Reservoir-South Branch South Fork Ogden River:

12.8 acres

TOTAL: 12.8 acres

STREAMS

Streams: 151.6 feet

Tier I: Stream and Buffer: 0.3 acres
Tier II: Intermediate Buffer Zone: 0.5 acres

Tier III: Outer Buffer Zone: 1.3 acres

TOTAL: 2.1 acres

CANALS

Tier II: Canal and Buffer: 0.1 acres

TOTAL: 0.1 acres

LAKES

Tier II: Intermediate Buffer Zone: 0.3 acres
Tier III: Outer Buffer Zone: 2.7 acres

TOTAL: 3.0 acres

WETLANDS

Tier I: Wetland and Buffer: 1.0 acres
Tier II: Intermediate Buffer Zone: 1.5 acres
Tier III: Outer Buffer Zone: 3.1 acres

TOTAL: 5.6 acres

WATER QUALITY

Tier I: Source Protection Zone: 11.5 acres
Tier II: Primary Recharge Zone: 5.0 acres

TOTAL: 16.6 acres

ECOLOGY

WILDLIFE CONSERVATION SPECIES

Tier I: Federally Protected Species: 1 wildlife conservation species

Tier II: State Protected Species: 1 wildlife conservation species
Tier III: At-risk Wildlife Species: 1 wildlife conservation species

TOTAL: 3 wildlife conservation species

Federally Protected Species

Greater Sage-grouse

State Protected Species

Bald Eagle

At-risk Wildlife Species

Bonneville Cutthroat Trout

WILDLIFE CONNECTIVITY ACROSS
UTAH HIGHWAYS

Tier III: Moderate Priority: 20,737.2 feet

TOTAL: 20,737.2 feet

ENVIRONMENTAL HAZARDS

HAZARDOUSE WASTE SITES

Tier II: Secondary Buffer Zone: 0.0 acres

TOTAL: 0.0 acres

Hazardouse Waste Sites Intersected: 1 LUST Tank

OPEN SPACE

PRIME FARMLAND

Tier I: Prime Farmland: 2.0 acres

Tier II: Prime Farmland with 1 Condition: 2.0 acres

TOTAL: 4.0 acres

OPEN SPACE

Tier I: Section 4(f) Implications: 64.0 acres

TOTAL: 64.0 acres

LAND USE

LAND USE

Land Use Intersected:

Agriculture: 3.1 acres

Commercial/Industrial: 0.6 acres

Residential: 1.1 acres

TOTAL: 4.7 acres

LAND DEVELOPMENT

Land Development Intersected:

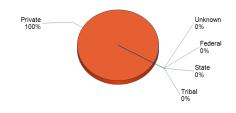
Developed, Open Space - Low Intensity: 5.8 acres

TOTAL: 5.8 acres

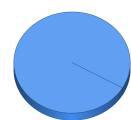
PARCELS

ROW Acreage: 12.8 acres Parcel Acreage: 12.8 acres Number of Parcels: 17

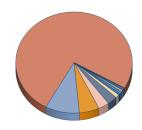
Parcel Distribution:



Federal: 0.0 acres



Private: 12.8 acres



REPORT DETAILS

PEL SYSTEMS EVALUATED BY REPORT

Agricultural Protection Areas -- LIMITED EXTENT

Air Quality

Archeological Sites

Canals

Conservation & Mitigation

Floodplains -- LIMITED EXTENT

Hazardous Waste Sites

Historic Districts

Historic Sites

Impaired Waters -- LIMITED EXTENT

Lakes

Lakes - Programmatic Mitigation

Land Development

Land Use

Open Space

Paleontological Sensitivity

Parcels

Parks

Prime Farmland -- LIMITED EXTENT

Rare Plants

Solid Waste Sites

Streams

Streams - Programmatic Mitigation

Tribal Land

Water Quality

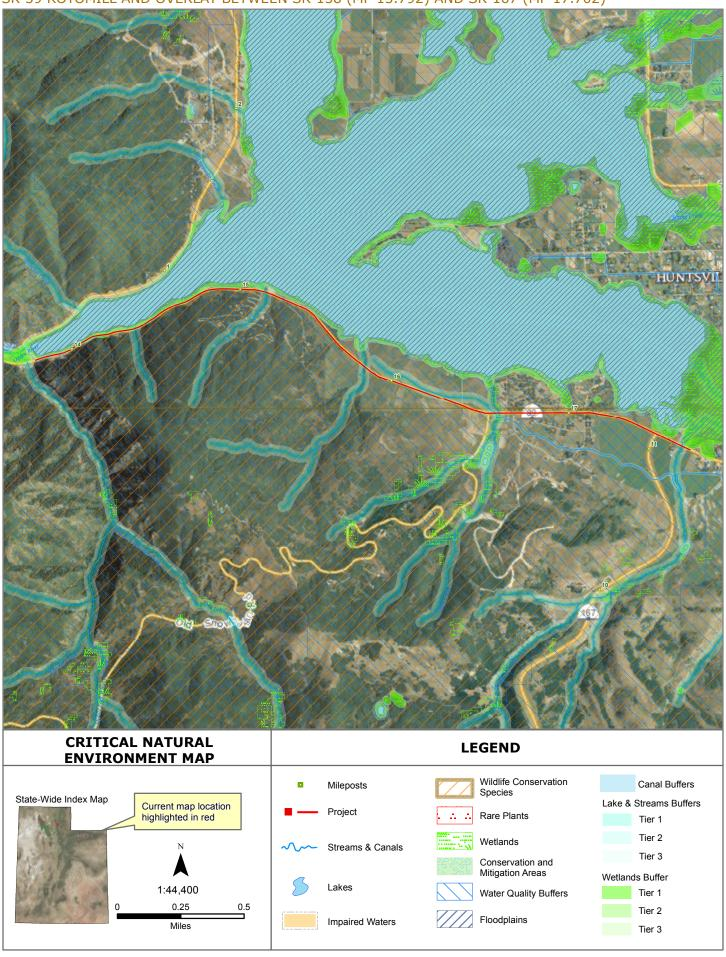
Watersheds

Wetlands - NWI / WRLU -- LIMITED EXTENT

Wetlands - NWI Programmatic Mitigation -- LIMITED EXTENT

Wetlands - SWReGAP
Wildlife Connectivity Across Utah Highways
Wildlife Conservation Species

SR-39 ROTOMILL AND OVERLAY BETWEEN SR-158 (MP 13.792) AND SR-167 (MP 17.702)



SR-39 ROTOMILL AND OVERLAY BETWEEN SR-158 (MP 13.792) AND SR-167 (MP 17.702)

