
The Central Texas Greenprint for Growth

A Regional Action Plan for Conservation and Economic Opportunity







Central Texas is Booming

- Central Texas has a population of 1.5 million people
- Within 20-40 years, experts predict that nearly 3 million people will call our region home

How do you enhance economic development, preserve quality of life, and protect our unique natural resources before they are lost?



Central Texas Greenprint for Growth

A tool for balancing sustainable conservation goals with the infrastructure needs of our rapidly urbanizing region

About Greenprint for Growth

- Unique application of Geographic Information System (GIS)
 modeling and mapping technology integrated with local
 conservation goals to help communities make strategic,
 objective decisions about land conservation and development
 priorities.
- Used successfully in more than 40 areas around the country to identify lands whose protection could meet multiple conservation priorities
- Helps diverse community members reach common ground on conservation priorities as well as development and infrastructure goals.

Greenprint for Growth Process

- Identify conservation goals for each county
- 2. Convert conservation goals into mappable criteria
- 3. Create maps that reflect each county's goals
- 4. Weight goals according to community priorities
- 5. Create overview maps that reflect each county's priorities & identify areas meeting multiple priorities

Identify Conservation Goals for Each County

- Protect Water Quality and Quantity
- Enhance Park and Recreational Opportunities
- Protect Sensitive Ecological Resources
- Protect Cultural/Historic Resources
- Protect Scenic Corridors
- Conserve Farm and Ranch Land



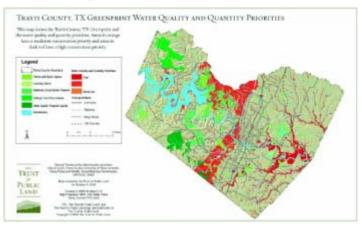
Convert Conservation Goals into Mappable Criteria

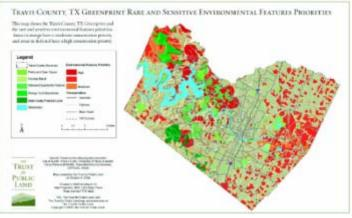
Sensitive Ecological Area Priorities

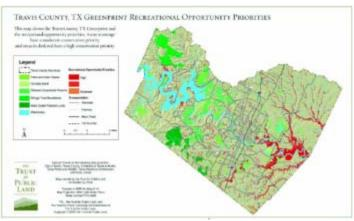
- High Quality Woodlands
- Migratory Bird Habitat
- Wildlife Connectivity
- Geologic Features
- Sensitive Environmental Features
- Native Prairies
- Riparian Corridors
- Springs
- Threatened and Endangered Species

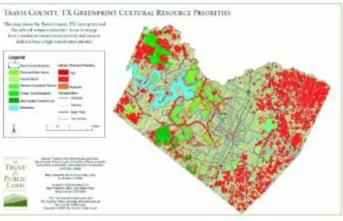


Create Maps that Reflect Each County's Goals



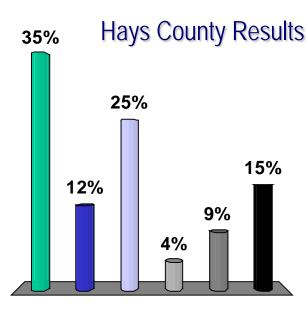






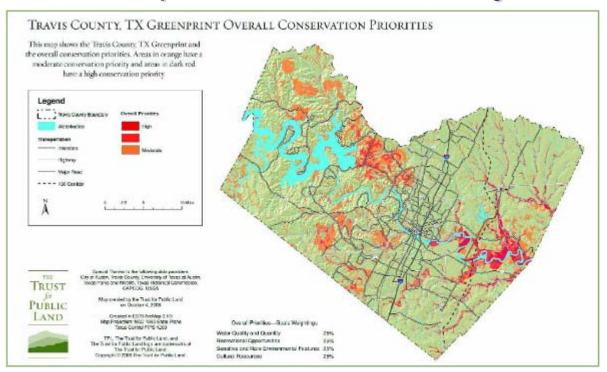
Weight Goals According to Community Priorities





Protect Water Quality... and R... Eco... and ... Corris... and ...

Create Overview Maps that Reflect Each County's Priorities





Central Texas Greenprint Resources

- **Regional Report**
 - Process and Outline
 - Greenprint Opportunity Maps
 - Current Conditions and Planning Summary
 - Level of Service Analysis
 - Implementation Strategies & Funding Opportunities
- Hays, Bastrop, and Caldwell County Brochures
- **Supporting Maps and Data** Available
- Information Clearinghouse at www.capcog.org



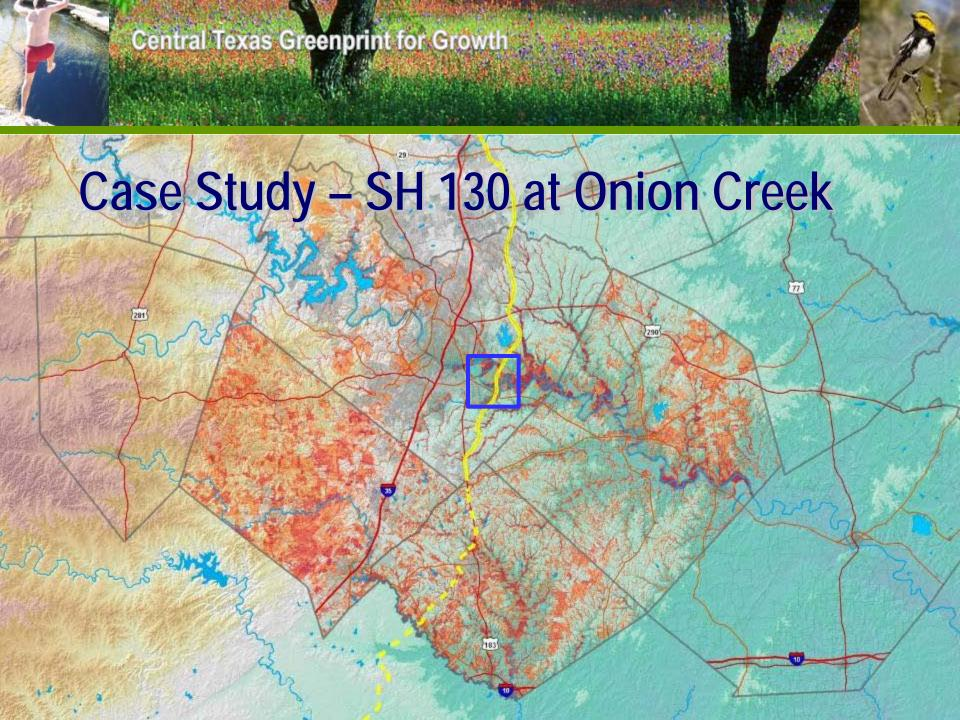


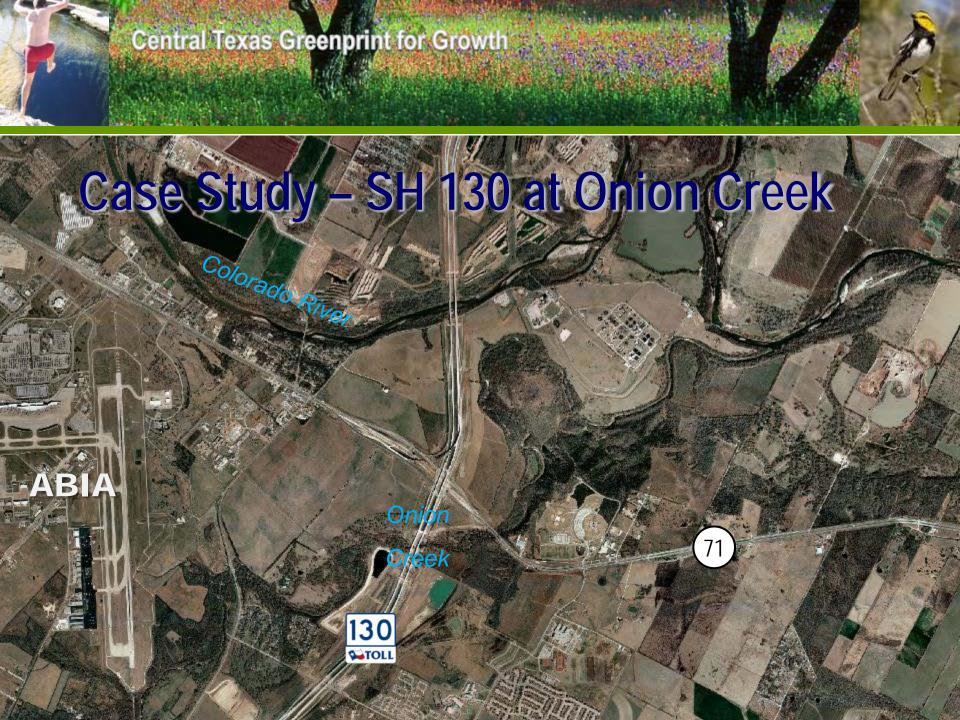


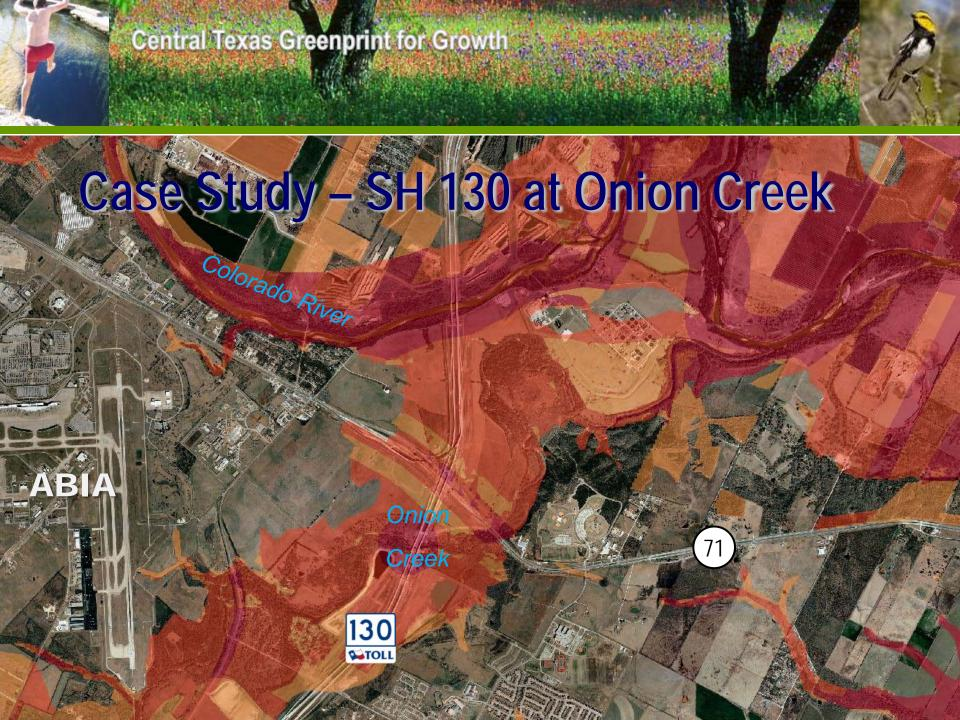
How Can We Use the Greenprint?

- Identify infrastructure corridors which support growth and maintain our natural resources
- Avoid and/or mitigate conflict between growth and conservation
- Analyze the priorities of one parcel of land, one community, or the entire region
- Encourage sustainable growth that preserves our region's unique identity

Central Texas Greenprint for Growth Conservation priorities cross county lines Legend Link -... 🔲 🗆 🗙 http://data.capcog.org Greenprint Conservation **Priorities** Moderate High



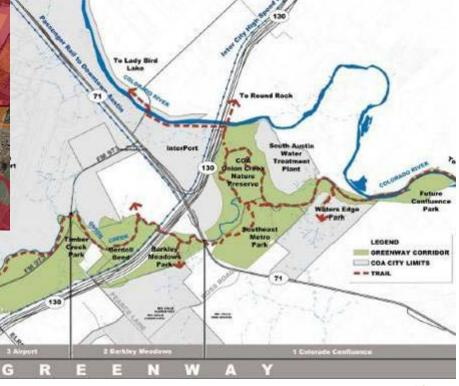




Onion Creek Greenway - Concept Plan



One missed opportunity... one success



Central Texas Greenprint for Growth



Greenprint – Ongoing Efforts

- Continue to promote use of tool (report / maps) and online interactive mapping
- Educate stakeholders (public and private sector)
- Work with planners from jurisdictions and agencies to integrate into planning
- Already influenced:
 - Bastrop County Transportation Plan
 - Caldwell County Transportation Plan
 - Travis County conservation rankings and greenway land acquisition prioritization

Selected Sustainable Communities Principles:

How Greenprint helps achieve -

- Enhance integrated planning and investment. The partnership will seek to integrate housing, transportation, water infrastructure, and land use planning and investment. HUD, EPA, and DOT propose to make planning grants available to metropolitan areas and create mechanisms to ensure those plans are carried through to localities.
- Provide a vision for sustainable growth. This effort will help communities set a vision for sustainable growth and apply federal transportation, water infrastructure, housing, and other investments in an integrated approach that reduces the nation's dependence on foreign oil, reduces greenhouse gas emissions, protects America's air and water, and improves quality of life.
- Redevelop underutilized sites. The partnership will work to achieve critical environmental justice
 goals and other environmental goals by targeting development to locations that already have
 infrastructure and offer transportation choices.
- Align HUD, DOT, and EPA programs. HUD, DOT, and EPA will work to assure that their
 programs maximize the benefits of their combined investments in our communities for livability,
 affordability, environmental excellence, and the promotion of green jobs of the future. HUD and
 DOT will work together to identify opportunities to better coordinate their programs and encourage
 location efficiency in housing and transportation choices. HUD, DOT, and EPA will also share
 information and review processes to facilitate better-informed decisions and coordinate
 investments.

Lessons Learned

- Important to gain early understanding and "buy-in" to project
- Frequent and accessible communications with stakeholders is very useful in building and keeping interest
- Difficult to gather truly diverse stakeholder groups-need extra effort
- Electronic polling devices are huge timesavers and consensus-builders
- MOUs among different jurisdictions and agencies are extremely difficult to secure
- Requires ongoing marketing and outreach
- Need to set parameters of what can and cannot be done with tools, data

Questions? For More Information...

Sally Campbell
ECT Executive Director

(512) 916-6037

scampbell@envisioncentraltexas.org





David Fowler

Senior Planner

(512) 916-6165

dfowler@capcog.org